AGA KHAN UNIVERSITY EXAMINATION BOARD HIGHER SECONDARY SCHOOL CERTIFICATE CLASS XII

ANNUAL EXAMINATIONS 2022

Geography

Total Time: 2 hours 10 minutes

Total Marks: 65 (50-Theory & 15-Alternate to Practical)

INSTRUCTIONS

1. Read each question carefully.

2. Answer the questions on the separate answer sheet provided. DO NOT write your answers on the question paper.

3. There are 100 answer numbers on the answer sheet. Use answer numbers 1 to 65 only.

4. Question Distribution

рином	(A)'	1	>
	Theory	>	Alternate to Practical (ATP)
\ .	50 MCQs	R	15 MCQs

5. In each question, there are four choices A, B, C, D. Choose ONE. On the answer grid, black out the circle for your choice with a pencil as shown below.

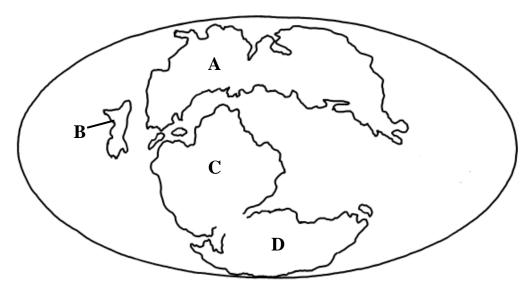
	A
Correct Way	Incorrect Ways
1 (A) (B) (D)	1 (A) (B) (Ø) (D)
	2 (A) (B) (C) (D)
	3 (A) (B) (X) (D)
	4 (A) (B) (Ø) (D)

Candidate's Signature

- 6. If you want to change your answer, ERASE the first answer completely with a rubber, before blacking out a new circle.
- 7. DO NOT write anything in the answer grid. The computer only records what is in the circles.
- 8. The marks obtained on the 50 MCQs will be equated to the total marks of 85 for the theory examination results.
- 9. You may use a scientific calculator if you wish.

THEORY (Questions 1-50)

- 1. The super continent landmass that existed around 250 million years ago is known as
 - A. Pangaea.
 - B. Laurasia.
 - C. Godwana.
 - D. Panthalassa.
- 2. The CORRECT location of Laurasia is



- 3. Which of the following phenomenon resulted in the study of the continental drift theory?
 - A. The coastlines of Africa and South America appear to fit together
 - B. Change in seasons due to the rotation of the Earth and wind movement
 - C. The formation of rift valley and fold mountain all over the Earth's surface
 - D. The Atlantic Ocean gets a little bigger each year and the Pacific a little smaller, by a few millimetres
- 4. In 1912, Alfred Wegener put forward his theory on continental drift. This theory was later supported by the evidences collected through
 - A. fossils of plants and animals.
 - B. monuments found at different continents.
 - C. climatic changes occurring at different regions.
 - D. the formation of rocks under different conditions.
- 5. Panama Canal is economically important for United States of America (USA) because
 - A. 10 percent of USA shipping passes through the canal.
 - B. 20 percent of the world trade is done through this route.
 - C. 25 percent of petroleum is moved using the canal.
 - D. 30 percent of the employment in USA is due to the canal.

Page 3 o	f 16			
6.	Maldives holds strategic importance for India MAINLY to counter the influence of			
	A.	China.		
	B.	Russia.		
	C.	Islamic fundamentalism.		
	D.	United States of America.		
7.	Due to	o its geographical position, Indonesia plays an important geo-strategic role as it controls		
	A.	major maritime choke-points.		
	B.	political stability in neighbouring states.		
	C.	economic decisions in the South Asian States.		
	D.	development of oceanic pressure in the Indian Ocean.		
8.	The a	reas in Asia that are MAINLY covered with tropical rainforests are		
	A.	Japan, Indonesia and Vietnam.		
	B.	Nepal, Sri Lanka and Malaysia.		
	C.	Arabian Peninsula, India and China.		
	D.	Indonesia, Malay Peninsula and Cambodia.		
9.	The tropical and equatorial air masses that arise from the South of Asia are restricted to penetrate towards Central Asia due to the presence of			
	A.	rivers and lakes.		
	B.	a series of fold mountains.		
	C.	archipelagos and peninsulas.		
	D.	a stretch of tropical rainforests.		
10.	The e	arlier exploration of the continent of Africa was superficial and MAINLY centred		
10.		d the trade of		
		<i>^′0</i> [∗]		
	A.	oil and gas.		
	B.	spices and silk.		
_	C.	gold and slaves.		
7	D.	diamonds and pottery.		
11.	The c	limate of southern and northern fringes of Africa are influenced by		
	A.	deserts.		
	B.	oceans.		
	C.	grasslands.		
	D.	tropical rainforest.		
12.		Vile Valley has been important for the continent of Africa throughout history and till because it provides		
	A.	fertile land.		
	В.	inland trade routes.		
	C.	climatic variations.		
	D.	oil and gas reserves.		

PLEASE TURN OVER THE PAGE

Page 4 of 16 13. The river system that is the lifeline for the people of South America is A. Victoria. Yangtze. B. C. Amazon. D. Mississippi. 14. The city of La Paz in South America is famous because of its markets and monuments. A. B. geographical location. C. cultural variation. trading routes. D. Which of the following country is NOT a part of the Pan American Highway? 15. A. Bolivia B. **Ecuador** C. Columbia D. Venezuela 16. The continent of North America was discovered during the European exploration. At that time, it was considered to be A. India. B. Sri Lanka. C. Indonesia. D. Cape of Good Hope. Unlike other countries in North America, the population pyramid of Mexico has a structure 17. of a wider base and a wider top. A. B. wider base and a narrow top. C. narrow base and a wider top. D. narrow base and a narrow top. Read the following factors: 18. Prevention from influence of sea I. Surrounded by Pacific and Atlantic Oceans II. III. Located between Equator and the Tropic of Cancer Absence of mountain barrier to the cold Arctic Winds IV. The reason behind the extreme climatic conditions in the interior of the continent of North America is I and II. Α. I and IV. В. II and III. C. III and IV. D.

19. In the North America-Mexico region, the agricultural land has been operated on the basis of 'Haciendas'.

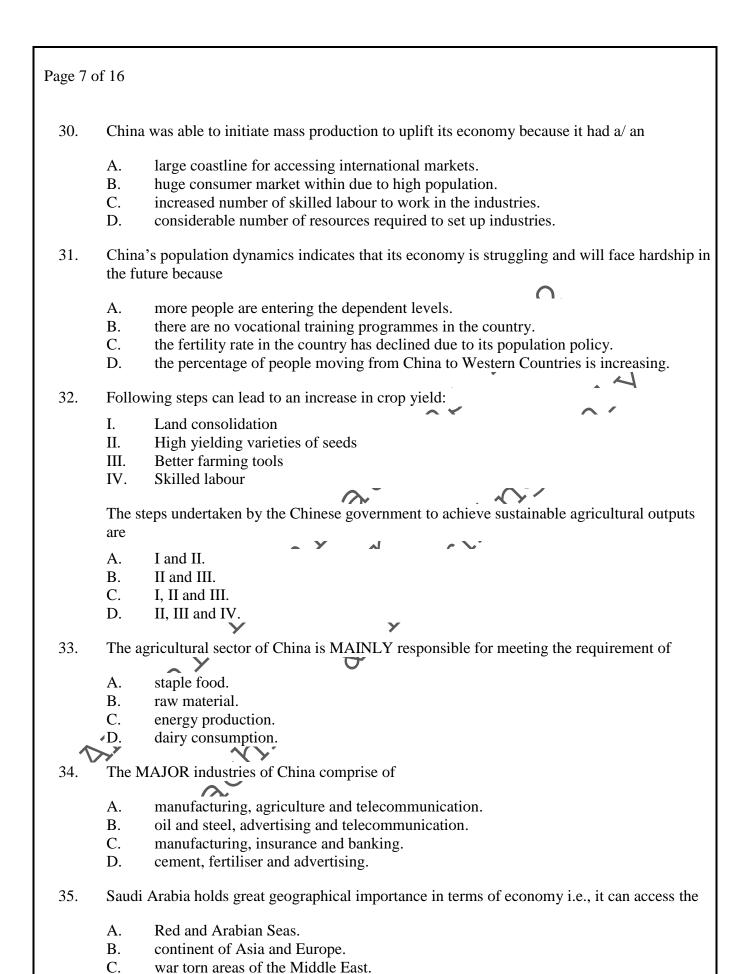
The concept of 'Haciendas' can be aligned with that of

- A. feudalism.
- B. slave trade.
- C. subsistence farming.
- D. industrial revolution.
- 20. The continent of Europe shares its eastern boundary with the physical landform of
 - A. Arctic Ocean.
 - B. Atlantic Ocean.
 - C. Ural Mountains.
 - D. Alps Mountains.
- 21. Apart from agriculture, rivers in Europe are MAINLY used as a source of
 - A. fishing and tourism.
 - B. transportation and fishing.
 - C. hydroelectricity and tourism.
 - D. hydroelectricity and transportation.
- 22. The physical landscape of Scandinavia is MAJORLY shaped by the process of
 - A. glaciation.
 - B. weathering.
 - C. land sliding.
 - D. tectonic movements.
- 23. The given image shows the physical feature of Australia i.e.



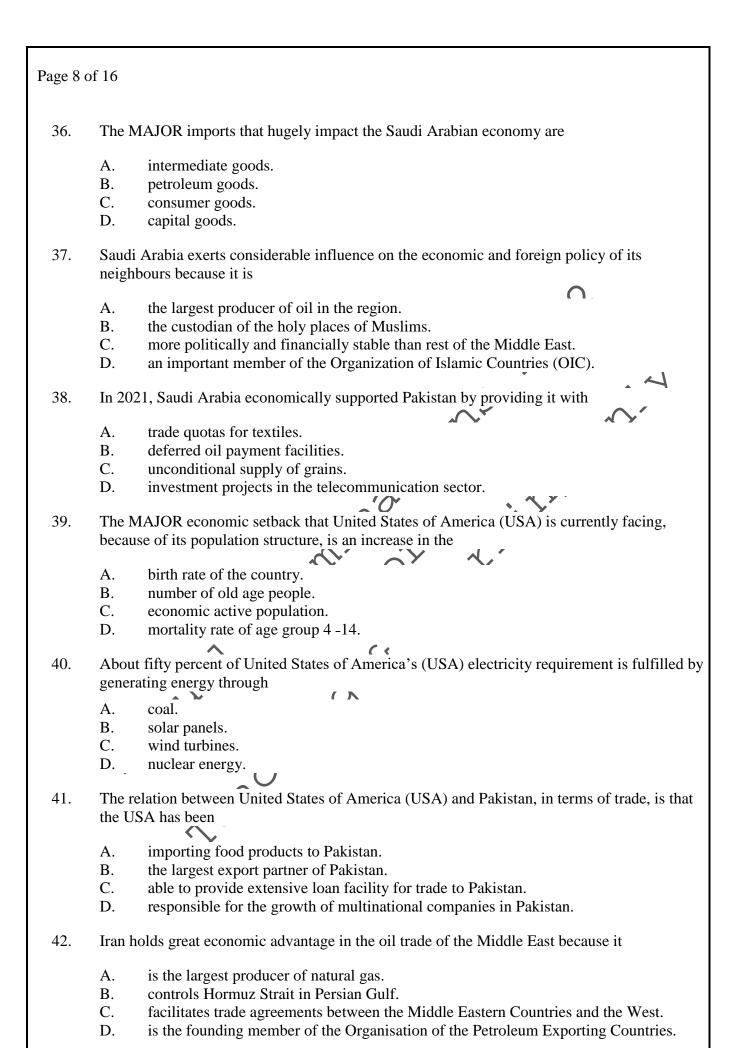
- A. semi-desert vegetation.
- B. western plateau.
- C. Ayers Rock.
- D. Coral Reef.

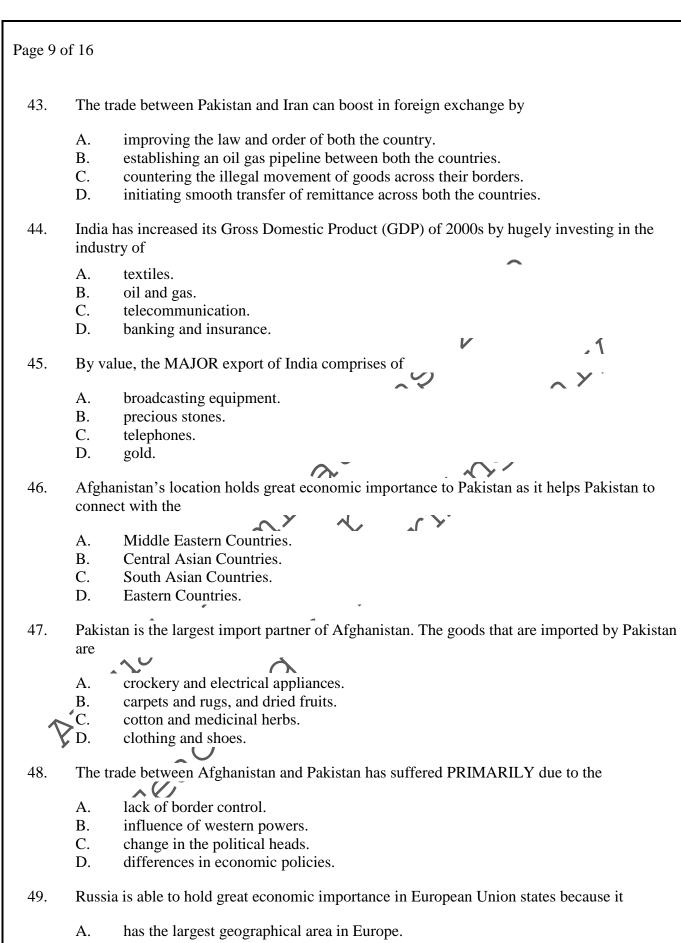
Page 6	of 16					
24.	The archipelago found in the continent of Oceania is					
	A. Japan.					
	B. Indonesia.					
	C. Philippines.					
	D. New Zealand.					
25.	Due to its coastal line, Pakistan holds strategic economic importance as it has					
	A. warm waters to run trade throughout the year.					
	B. the only port that provides sea access to Central Asian States.					
	C. more than three functional ports to facilitate trading activities.					
	D. access to both Atlantic and Pacific Oceans through the Arabian Sea.					
26.	Pakistan has an added economic advantage due to its population's					
	A. decreasing death rate.					
	B. decreasing fertility rate.					
	C. increasing labour force.					
	D. increasing employment rate.					
27.	The rural areas of Punjab and Sindh have large arable lands which are not effectively utilised					
	for irrigation purposes.					
	The reason behind this is					
	A. large landholdings.					
	B. government reforms.					
	\mathcal{C}					
	C					
	D. construction of dams and barrages.					
28.	Economic support is equated with the following factors:					
	I. Employment					
	II. Raw material					
	III. Foreign exchange					
	IV. Research and development					
Agriculture is considered as the backbone of Pakistan's economy as it provides support through						
	A. I only.					
	B. I and II.					
	C. I, II and III.					
	D. I, III and IV.					
29.	The MAJOR power resource of Pakistan is					
	•					
	A. fossil fuels.					
	B. solar energy.					
	C. hydro energy.					
	D. nuclear energy.					



Middle Eastern and Central Asian States.

D.





В. has the most stable economic system in Europe.

is historically considered to be unconquerable during wars. C.

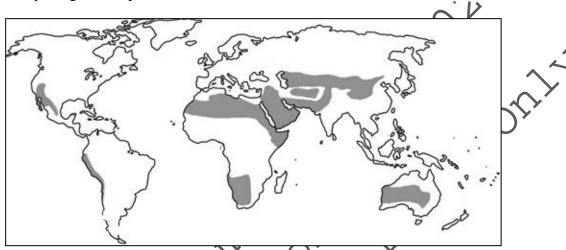
is responsible for the supply of oil and natural gas to the states. D.

Page 10 of 16

- 50. Which of the following goods does Pakistan MAJORLY export to Russia?
 - A. Wheat
 - B. Carpets
 - C. Citrus fruit
 - D. Surgical instruments

ALTERNATE TO PRACTICAL (ATP: Questions 51-65)

51. Study the given map.



The areas shaded grey in the given world map depict the

- A. tropical rainforest lands.
- B. lands of the Midnight Sun.
- C. fold and fault mountain ranges.
- D. temperate deserts and semi-deserts.

Pilit. Ceachirt.

52. Study the given map of South America.



In the given map, the waterfall indicated by point 'P' is

- A. Angel Falls.
- B. Iguazu Falls.
- C. Niagara Falls.
- D. Victoria Falls.

53. Read the following features.

atures.

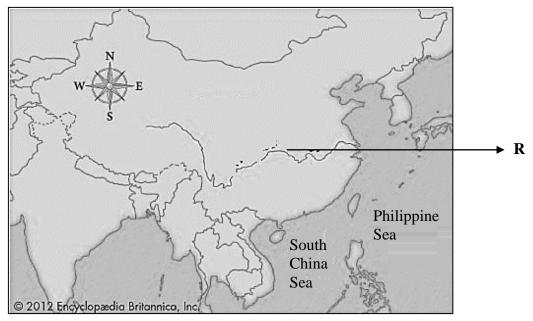
- The biome is also referred to as the boreal forest.
- It is covered with lakes, which is filled with mineral and organic matter to form bogs.
- It occupies a vast area below the tundra, extending completely across Canada and interior Alaska.

The given features describe the characteristics of

- A. semi-arid vegetation.
 - B. temperate grasslands.
 - C. tropical monsoon lands.
 - D. northern coniferous forest lands.




54. Study the given map of Asia.



The 'R' given in the map depicts the River

- A. Yellow.
- B. Ganges.
- C. Yangtze.
- D. Mississippi.
- 55. Which of the following statements is TRUE about tropical rainforests?
 - A. It has rich biodiversity.
 - B. It receives low amount of precipitation.
 - C. Its annual range of temperature is very high.
 - D. It has strong and long-lasting frost in winter.
- 56. The Himalayan Fold mountains are formed due to the movement of
 - A. Pacific and Indian tectonic plates.
 - B. Eurasian and Indian tectonic plates.
 - C. Australian and African tectonic plates.
 - D. South American and Caribbean tectonic plates.
- 57. The statement that is TRUE about rivers is that they
 - A. are bodies of water surrounding a piece of land.
 - B. are temporary bodies of fresh water surrounded by land.
 - C. cover 70 percent of the Earth's surface and have salty water.
 - D. are freshwaters flowing across the surface of the land to the sea.

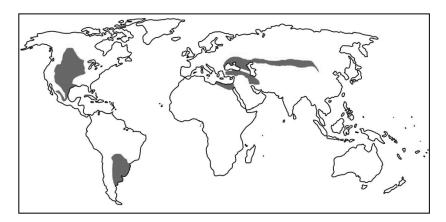
58. Which of the following images CORRECTLY depicts the Mediterranean vegetation?



- 59. Read the following descriptions:
 - The average annual precipitation is almost zero.
 - It is an extremely dry area of land with sparse vegetation.
 - There is a shortage of available moisture for plants, resulting from an imbalance between precipitation and evapotranspiration.

The given descriptions describe the characteristics of

- A. deserts.
- B. alpine vegetation.
- C. temperate grassland.
- D. semi-arid vegetation.
- 60. The statement that is TRUE about Savanna and Savanna Woodlands is that it
 - A. has hot, dry summers and mild, wet winters.
 - B. provides home to many large and small animals.
 - C. is characterised by an open tree canopy i.e., scattered trees.
 - D. grows in regions lying between 20° and 30° north and south latitudes.
- 61. Study the given map.



The areas shaded grey in the given world map depict

- A. tropical rainforests.
- B. Savanna woodlands.
- C. temperate grasslands.
- D. Mediterranean vegetation.

PLEASE TURN OVER THE PAGE

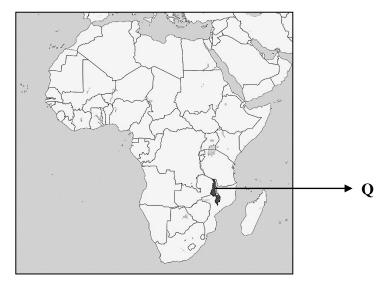
Page 14 of 16

- 62. All of the following are the features of the semi-arid vegetation EXCEPT that
 - A. these areas do not host a lot of animals.
 - B. it receives very minimal rainfall that can support vegetation.
 - C. plants grown have thorny branches or waxy cuticles to reduce water loss.
 - D. it is one of the Earth's largest biomes and is dominated by broad-leaved trees.
- 63. Tropical rainforests MAINLY support the growth of
 - A. Eucalyptus trees.
 - B. Deciduous plants.
 - C. Coniferous forests.
 - D. grassland vegetation.
- 64. Read the following facts:
 - It is the world's longest river.
 - It played a crucial role in the development of the Egyptian civilisation.

Which of the following rivers is identified from the given facts?

- A. Nile
- B. Yellow
- C. Ganges
- D. Zambezi

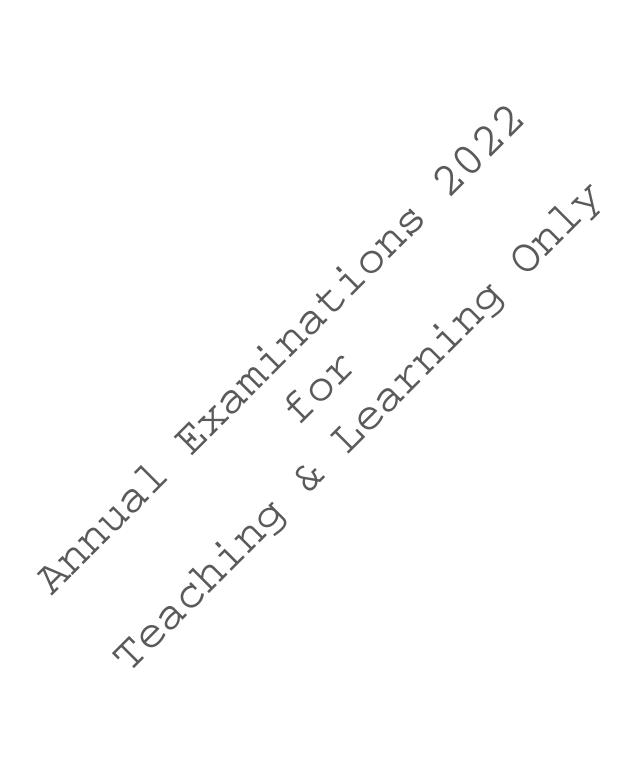
65. Study the given map of Africa.



The 'Q' on the given map indicates Lake

- A. Baikal.
- B. Malawi.
- C. Victoria.
- D. Superior.

Please use this page for rough work



Please use this page for rough work

Annual sixaminas & Learning only